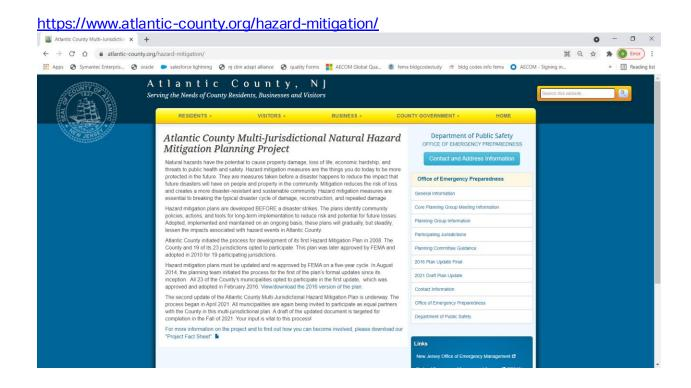
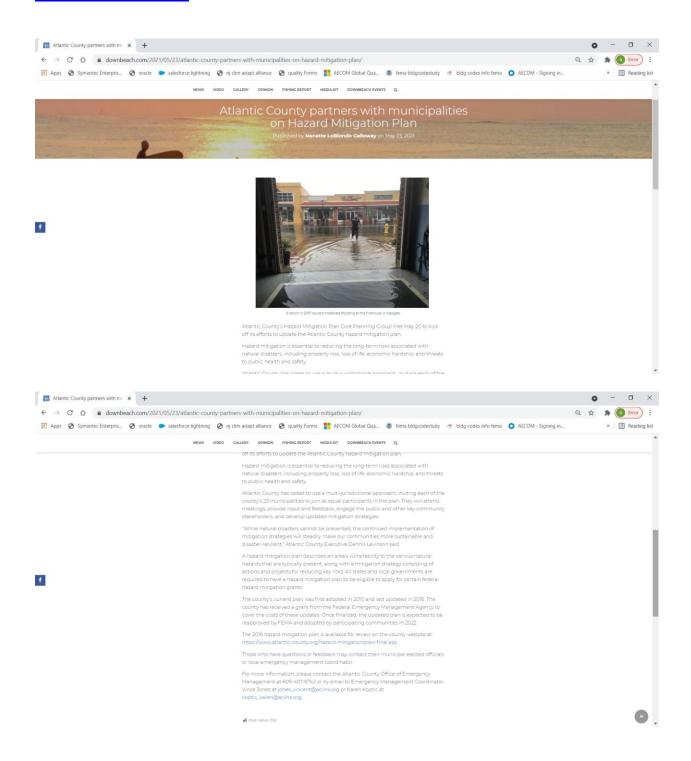
## APPENDIX 1.3 -PRESS RELEASES, NEWS ARTICLES, ONLINE **COVERAGE**

This appendix represents a sampling of press releases, articles in local news media / social media and online websites regarding the mitigation plan update.



https://www.downbeach.com/2021/05/23/atlantic-county-partners-with-municipalities-on-hazard-mitigation-plan/



### http://www.eggharborcity.org/2021/05/atlantic-county-multi-jurisdictional-natural-hazardmitigation-planning-project-2021

Egg Harbor City » Blog Archive » Atlantic County Multi-Jurisdictional Natural Hazard Mitigation Planning Project 202



## <u> Egg Harbor City, The Place To Be...We Got It All!</u>

Tuesday June 29th 2021



- Additional Resources
- Departments & Services
  Egg Harbor City Municipal Alliance Egg Harbor Lake
- **Events Calendar**

- Mayor & Common Council Council Committees
- Boards & Commissions
- Your Lawmakers Hotlines & Emergency Numbers
- Education
- Egg Harbor City Photos

#### Atlantic County Multi-Jurisdictional Natural Hazard Mitigation Planning Project 2021

The City is participating in the County's 2nd update of its Pre-Disaster Mitigation Plan. See the Atlantic County website for more information.

https://www.atlantic-county.org/hazard-mitigation/

Natural hazards have the potential to cause property loss, loss of life, economic hardship, and threats to public health and safety. While an important aspect of emergency management deals with disaster recovery (the actions that a community takes to repair damages), an equally important aspect of emergency management involves hazard mitigation – sustained actions taken to reduce long-term risk to life and property. They are things we do today to be more protected in the future. For example, elevating or acquiring buildings in flood hazard areas, relocating critical facilities out of hazard areas, using fire-resistant construction materials in wildfire hazard areas, etc. Hazard mitigation actions are essential to breaking the typical disaster cycle of damage, reconstruction, and repeated damage. With careful selection, they can be long-term, cost-effective means of reducing risk and helping to create a more sustainable and disaster-resilient community

A hazard mitigation plan describes an area's vulnerability to the various natural hazards that are typically present, along with an array of actions and projects for reducing key risks. This project list is known as a "mitigation strategy." While natural disasters cannot be prevented from occurring, the

6/28/2021

Egg Harbor City » Blog Archive » Atlantic County Multi-Jurisdictional Natural Hazard Mitigation Planning Project 2021

continued implementation of mitigation strategies identified in the plan will gradually, but steadily, make our communities more sustainable and disasterresilient.

The Multi-Jurisdictional Natural Hazard Mitigation Plan for Atlantic County was prepared between 2008 and 2010 to meet the requirements of the

Disaster Mitigation Act of 2000 (DMA 2000), which requires all states and local governments to have a hazard mitigation plan in order to be eligible to apply for certain types of federal hazard mitigation project grants. FEMA grant monies were received to cover the costs of the plan's development. apply for certain types of federal nazard mitigation project grants. FEMA grant monies were received to cover the costs of the plan's development. Atlantic County used a "multi-jurisdictional" approach, inviting all of the municipalities within the County to participate in the plan. At that time, 19 of the County's 23 jurisdictions opted to participate. This opened the door for the County and each of its 19 participating jurisdictions to apply to FEMA for hazard mitigation project funding, including monies which became available under recent Federal disaster declarations for Hurricane Irene and Superstorm Sandy in 2012. Plan participants have been working since the plan was initially approved by FEMA in 2010 to complete the projects that were listed in their mitigation strategies. The four communities that did not participate in the 2010 plan prepared a separate plan on their own in 2013; they have been invited to participate with the rest of the county in the overall multi-jurisdictional plan update. The County did their first update to their plan in

Hazard mitigation plans must be: (a) implemented on an ongoing basis, and (b) updated every five years to ensure that they remain applicable representations of local risk and locally-preferred risk reduction strategies. Atlantic County and its jurisdictions initiated the first formal plan update this summer; the process is ongoing. The updated plan is expected to be reapproved by FEMA and adopted by participating communities in 2021. The County has once again obtained FEMA grant funding to cover the cost of the plan update, and has opted to continue its 'multi-jurisdictional' approach. The County looks forward to all 23 of its municipalities participating. Each participating jurisdiction at stending meetings, providing feedback in a series of topic areas, reaching out to the public and other key stakeholders in the community, and developing an updated mitigation strategy. Successful participation in the plan update process is required to maintain eligibility to apply for mitigation project grants.

For questions or other feedback, or to find out how you can become involved, please contact your community's local elected official or Emergency Management Coordinator.

Search



· Pay Tax/Utility Bills



· Egg Harbor City Municipal Code



www.eggharborcity.org/2021/05/atlantic-county-multi-jurisdictional-natural-hazard-mitigation-planning-project-2021/

#### 6/28/2021

#### City of Somers Point, New Jersey | The Shore Starts Here

LIVE IN SOMERS POINT »

VISIT SOMERS POINT »



Community Profile

Government

Mayor

City Council

Budgets / Financial Reports

Services/ Departments

Recreation

Education City Solicitations

Municipal Code

Somers Point Links

Applications/ Registrations/Forms

the shore starts here! for the latest on the City's events, developments, business opportunities and more!





#### Select Language | ▼

#### **OUICK LINKS**

Atlantic 4 Hazard Mitigation Atlantic City Electric Atlantic County Hazard Mitigation

D.O.T Route 52 Project

Historic Preservation of Somers Point Program of Public Information CRS

Resident "Do Not Solicit" List SP Activity Hazard Mitigation Update

Somers Point Bayfest Somers Point Beach Concerts

Somers Point Business Association Somers Point Code Somers Point Cub Scout Pack 87

www.somerspointgov.org

#### WELCOME TO THE OFFICIAL WEB SITE OF THE CITY OF SOMERS POINT

Welcome to the City of Somers Point, New Jersey Web site. Somers Point is located approximately ten miles south-west of Atlantic City on Greate Egg Harbor Bay, where we have the charm of a quaint Bay Village reminiscent of the days of great fishing and shipbuilding which were the mainstay of old South Jersey.

With our many fine restaurants and marinas and a fabulous view of the bay from Kennedy Park (once known as "High Banks Park") this little town is one of the great attractions to the Jersey Shore. I invite everyone to explore this site in order to learn more about us, and then take the time to visit and enjoy what Somers point has to offer.

Sincerely

Mayor Jack Glasser

#### ANNOUNCEMENTS

#### Residential Sanitation and Recycle Schedule 2021

Residential Sanitation and Recycle Schedule 2021

#### Atlantic County Multi-Jurisdictional Hazard Mitigation Plan - Second Update 2021

The City of Somers Point is currently Participating in the Second Update of the Atlantic County Multi-Jurisdictional Hazard Mitigation Plan. Please see attachment.

#### Citizen Leadership Form

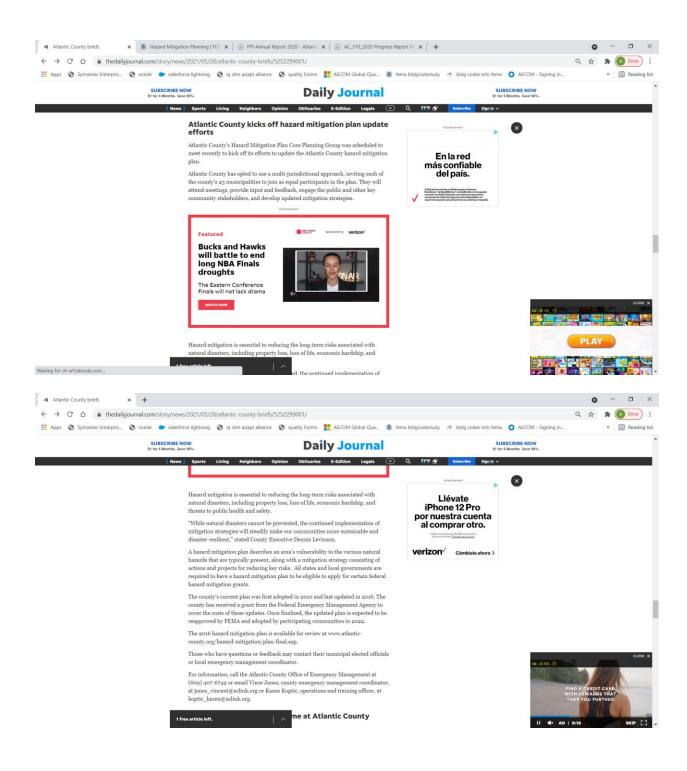
Citizen Leadership Form

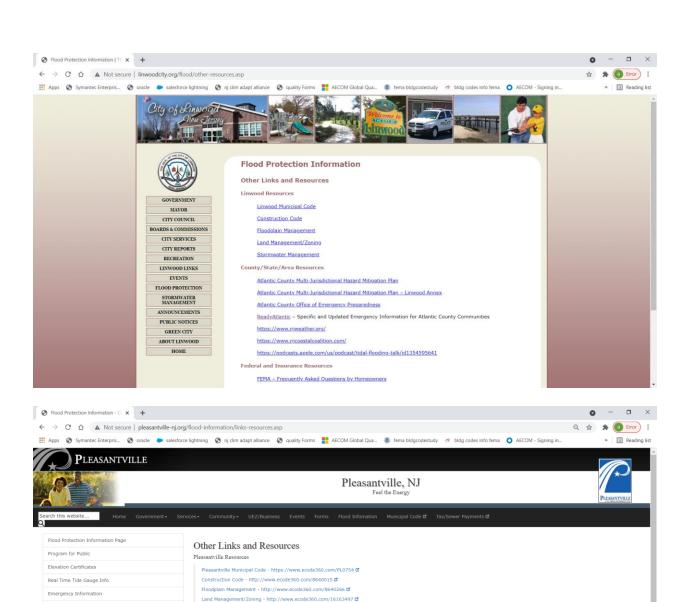
#### 5th Annual Art in the Park June 26 @ 10:00 am - 4:00 pm

The Somers Point Arts Commission presents the 5th annual Art in the Park at John F. Kennedy Park. Art in the Park features the work of a number of local and regional, professional and amateur artists for exhibit and sale, and a "plein aire" painting competition by artists painting on location. Prizes will be awarded to both professional and amateur artists; attendees to the event will vote for the People's Choice Award. Additional fun-filled attractions will include interactive art experiences for adults. and children, entertainment by the Tom Angello Jazz Trio and by local favorite singer/guitarist Marc Wasserman. There will be a children's clothesline art exhibit featuring the work of Somers Point Students in the after-school C.A.S.T.L.E program. Interactive art activities for children include Cardboard Construction, Collage Corner, Design & Paint Your Own Backpack, Yoga and Face painting. Food vendors include Jay's Crab Shack, Upper Sandwiches, Maui Joe's Shaved Ice, and Mr. Ice Cream Man. The event is free and open to the public. Kennedy Park provides handicapped parking and additional assistance will be provided by request two weeks prior to the event by emailing somersptarts@gmail.com.

#### City of Somers Point Fills New Recreation Role

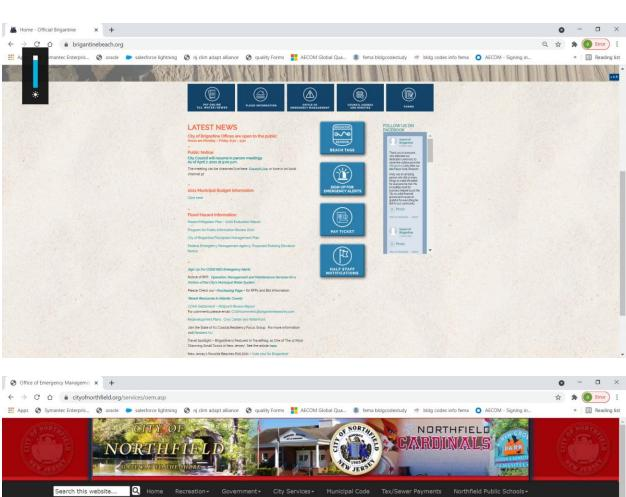
The City of Somers Point is pleased to announce the hiring of Douglas Shallcross as new Recreation Director for the City. Please join us in welcoming Doug to this new leadership role on behalf of the Administration, City Council, Volunteers, and the

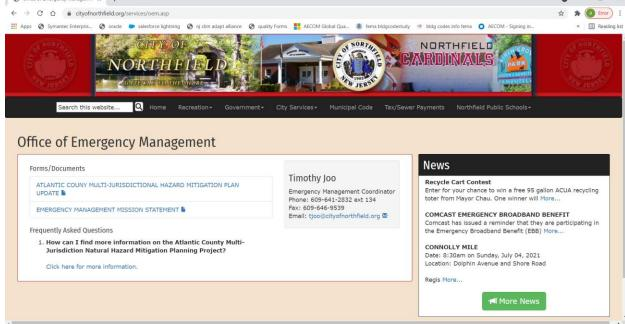




Stormwater Management - http://www.ecode360.com/8641647 &

Other Links and Resources





6/29/2021

Longport surveying residents for Hazard Mitigation Plan - DOWNBEACH







#### By NANETTE LOBIONDO GALLOWAY

LONGPORT – The borough is asking full- and part-time residents to take a 10-question survey to determine their knowledge of natural and man-made disasters. The results will help the borough coordinate activities that reduce injury and property damage from storms and fires.

According to Emergency Management Coordinator Bruce Funk, the survey will be used to update a hazard mitigation plan prepared in 2007. The results of the survey will help local officials develop priorities and goals and objectives that will help alleviate damage from flooding and storms.

"We want to find out what people know about potential hazards and if they are heeding our advice," he said.

Funk said nearly 75% of the goals and objectives developed as a result of the 2007 survey have been accomplished, including relocating to higher ground utilities in the boroupublic buildings, such as Borough Hall and the Volunteer Fire Department.

https://www.downbeach.com/2021/05/11/longport-surveying-residents-for-hazard-mitigation-plan/

2/7

6/29/2021

Longport surveying residents for Hazard Mitigation Plan - DOWNBEACH





flood regularly. The grant funded installation of water level sensors that collect real time data on flooding events. The OEM office can now predict flooding events will occur when the tide reaches 7 feet above normal, Funk said.

"We are now developing an early warning system to contact people who live in those areas when we expect flooding," he said.

Survey results will be compiled, and recommendations will be included in the borough's response to the Atlantic County Multi-jurisdictional Hazard Mitigation Plan Update. The county's plan was originally adopted in 2010 to meet the requirements of the Disaster Mitigation Act of 2000. All Atlantic County municipalities were invited to participate in the plan, which is updated every five years.

Funk said the survey was posted to the municipal website www.longportnj.gov two days ago and 10 people have already taken the survey.

f me of the questions ask what types of hazards are concerning to Longport residents, if they have taken steps to make their homes safer from hazards, what sources they use to obtain information, and if they have prepared a "To Go Kit" that contains all the necessary documents, medications and family contacts in the event they need to immediately evacuate.

The survey also gives responders the chance to sign up to receive automatic CodeRED notifications through email, voice messaging or text message.

The Longport Office of Emergency Management is also currently preparing its annual 16-page Longport Emergency Management Planning Guide, which will be mailed to all residents this summer.

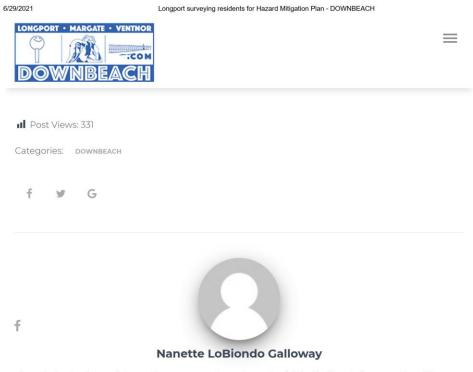
The guide includes important information about FEMA, the National Flood Insurance Program, and how to prepare your home for emergencies.

The borough is also participating in the Atlantic County Resiliency Plan, which includes input from many South Jersey coastal communities. That plan will target flooding as a regional issue and include planning beyond 2050.

To participate in the survey, see https://cities.formstack.com/forms/longport\_hazard\_mitigation\_survey.

 $\wedge$ 

https://www.downbeach.com/2021/05/11/longport-surveying-residents-for-hazard-mitigation-plan/

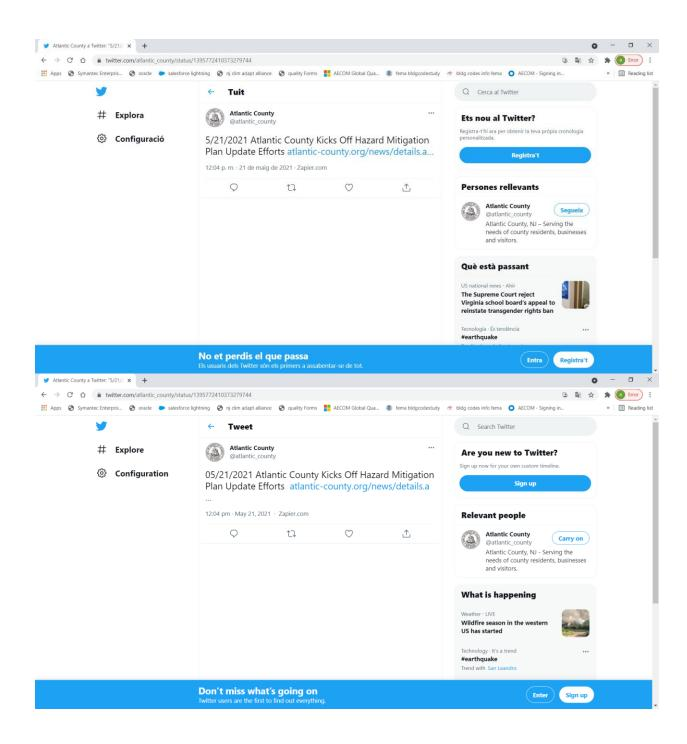


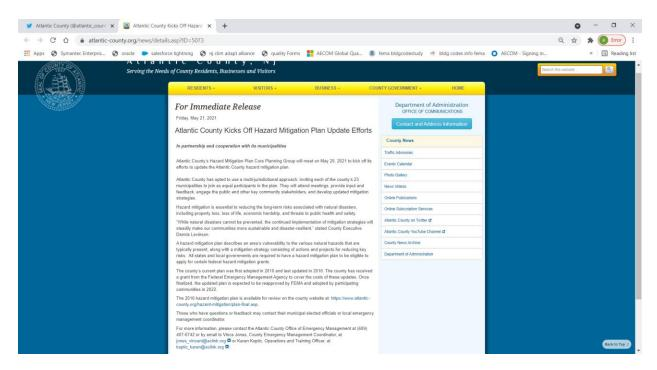
Award winning journalist covering news, events and people of Atlantic County for more than 20 years.

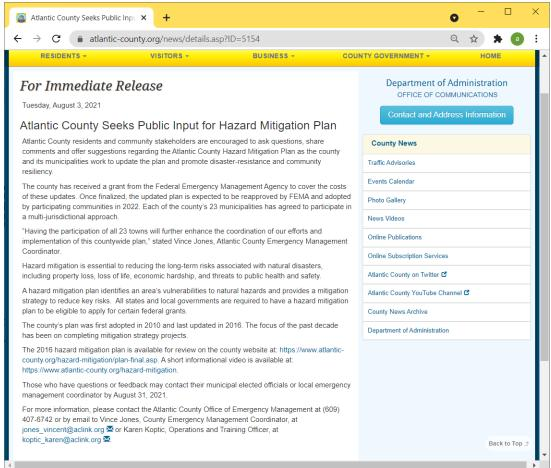
## Related Posts

https://www.downbeach.com/2021/05/11/longport-surveying-residents-for-hazard-mitigation-plan/surveying-residents-for-hazard-mitigation-plan-surveying-residents-for-hazard-mitigation-plan-survey-surve

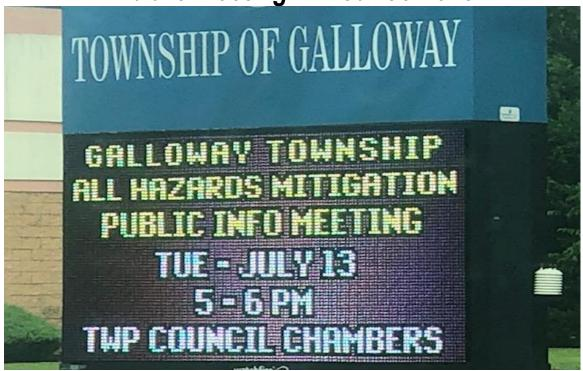
4/7





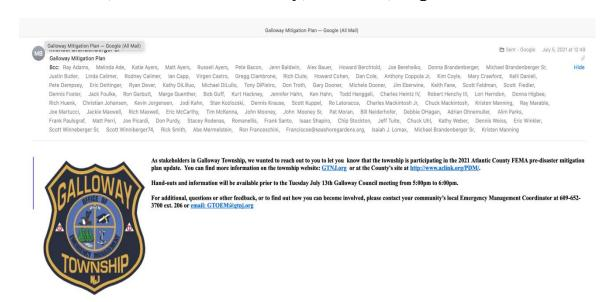


Galloway Township Electronic Message Board with Public Meeting Announcement



# **Email sent to stakeholders**

(LTCF, Stockton University, business, department heads)





You are here: Home News Atlantic County Multi-Jurisdictional Natural Hazard Mitigation Planning Project 2021

# Atlantic County Multi-Jurisdictional Natural Hazard Mitigation Planning Project 2021

Published: 29 June 2021 | Print | Email | Hits: 57

Galloway Township is participating in the Atlantic County's 2nd update of its Pre-Disaster Mitigation Plan

See the Atlantic County website for more information. https://www.atlantic-county.org/hazard-mitigation/

Natural hazards have the potential to cause property loss, loss of life, economic hardship, and threats to public health and safety. While an important aspect of emergency management deals with disaster recovery (the actions that a community takes to repair damages), an equally important aspect of emergency management involves hazard mitigation – sustained actions taken to reduce long-term risk to life and property. They are things we do today to be more protected in the future. For example, elevating or acquiring buildings in flood hazard areas, locating critical facilities out of hazard areas, using fire-resistant construction materials in wildfire hazard areas, etc. Hazard mitigation actions are essential to breaking the typical disaster cycle of damage, reconstruction, and repeated damage. With careful selection, they can be long-term, cost-effective means of reducing risk and helping to create a more sustainable and disaster-resilient community.

A hazard mitigation plan describes an area's vulnerability to the various natural hazards that are typically present, along with an array of actions and projects for reducing key risks. This project list is known as a "mitigation strategy." While natural disasters cannot be prevented from occurring, the continued implementation of mitigation strategies identified in the plan will gradually, but steadily, make our communities more sustainable and disaster-resilient.

The Multi-Jurisdictional Natural Hazard Mitigation Plan for Atlantic County was prepared between 2008 and 2010 to meet the requirements of the Disaster Mitigation Act of 2000 (DMA 2000), which requires all states and local governments to have a hazard mitigation plan in order to be eligible to apply for certain types of federal hazard mitigation project grants. FEMA grant monies were received to cover the costs of the plan's development. Atlantic County used a 'multi-jurisdictional' approach, inviting all of the municipalities within the County to participate in the plan. At that time, 19 of the County's 23 jurisdictions opted to participate. This opened the door for the County and each of its 19 participating jurisdictions to apply to FEMA for hazard mitigation project funding, including monies which became available under recent Federal disaster declarations for Hurricane Irene and Superstorm Sandy in 2012. Plan participants have been working since the plan was initially approved by FEMA in 2010 to complete the projects that were listed in their mitigation strategies. The four communities that did not participate in the 2010 plan prepared a separate plan on their own in 2013; they have been invited to participate with the rest of the county in the overall multi-jurisdictional plan update. The County did their first update to their jurisdictions plan update. The County did their first update to their jurisdictions.

Hazard mitigation plans must be: (a) implemented on an ongoing basis, and (b) updated every five years to ensure that they remain applicable representations of local risk and locally-preferred risk reduction strategies. Atlantic County and its jurisdictions initiated the first formal plan update this summer; the process is ongoing. The updated plan is expected to be reapproved by FEMA and adopted by participating communities in 2021. The County has once again obtained FEMA grant funding to cover the cost of the plan update, and has opted to continue its 'multi-jurisdictional' approach. The County looks forward to all 23 of its municipalities participating. Each participating jurisdiction is attending meetings, providing feedback in a series of topic areas, reaching out to the public and other key stakeholders in the community, and developing an updated mitigation strategy. Successful participation in the plan update process is required to maintain eligibility to apply for mitigation project grants.

For questions or other feedback, or to find out how you can become involved, please contact your community's local elected official or Emergency Management Coordinator at 609-652-3700 ext. 206 or email: GTOEM@gtnj.org

Next

Category: ROOT / News

Site

Hor

Eve

## **Borough of Longport**





#### PLEASE CLICK HERE FOR COVID-19 INFORMATION!

#### **NEWS & NOTICES**

Notice: Open Public Meeting Hazard Mitigation Committee and Local Emergency Planning Committee on August 27th at 9:30am. Click here.

- Longport Volunteer Fire Department's Annual Fire for August 21st has been RESCHEDULED TO AUGUST 28th due to weather concerns. Click here for information.
- · The Atlantic County Coastal Region Resilient NJ team wants to hear from you! Please visit our online mapping tool to provide your feedback on what areas of the region are vulnerable to flooding, where critical assets are in your community, and where a future resilience project might be located. Click here for more information!
- LONGPORT TAX BILL NOTICE 2021 THIRD QUARTER PROPERTY TAX

  BILLS: The Borough of Longport has not yet received the tax rate from the
  Atlantic County Board of Taxation. The due date for the 2021 Third Quarter
  Property Tax Bill will be extended. Once the rate is received, tax bills will be mailed with the new due date. We apologize for any inconvenience this may
- Opt-Out Form (Vote by Mail).
- · Click here for Letter from Mayor Russo Re: Rabbit Poison
- · Click here for information on rabbit resistant plants and flowers.
- Please come out and support this presentation by the Longport Green Team and local ornithologist, Kai Tripician, at 4:30 pm on August 24th inside Commission Chambers of Borough Hall located at 2305 Atlantic Avenue. Click here for more information.



08/25/2021

Planning/Zoning Board

08/27/2021 Hazard Mitigatio Committee and Local Emergency Planning Committee Meeting

08/28/2021

Volunteer Fire Department's Annual Fireworks Display

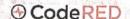
09/06/2021

Labor Day - Municipal Offices Closed

09/13/2021

Board of Education

Click images for information





https://www.downbeach.com/2021/08/31/longport-hazard-mitigation-meeting-focuses-on-reducing-vulnerabilities/



NEWS VIDEO GALLERY OPINION FISHING REPORT MEDIA KIT DOWNBEACH EVENTS (

# Longport hazard mitigation meeting focuses on reducing vulnerabilities Published by Nanette LoBiondo Galloway on August 31, 2021



Longport Zoning Officer Bruce Funk leads a resiliency meeting at Borough Hall.

#### By NANETTE LOBIONDO GALLOWAY

LONGPORT – Emergency Management Coordinator Bruce Funk Aug. 27 brought together members of two emergency management committees, the Board of Commissioners and Planning Board to discuss how to reduce the municipality's vulnerabilities and plan ways to mitigate damage from weather events.